

# DATA SETS ON COOPERATION

#### Ana Crespo Solana

High-Spanish Council of Research CCHS-CSIC

Budapest, 15-17 september 2010



# DATA SETS HISTORICAL GIS

- Data Sets must contain coordinates in terms of longitude and latitude
- Dissemination over Internet

DATA SHARING



- http://idahostate.acad emia.edu/JBJackOwe ns/Papers/84972
- (Ethical Guidelines for the used of Shared and distributed Data)



# Creation of a CONCEPTUAL MODEL: Objectives, previous steps

- Spatial Database
- GIS: handle a great volume of data and different kinds of information from historical sources
- Is geo-referenced
- Spatio-temporal component

- Issue to be solved: each database contained information from primary sources, literature and specialist bibliography integrated into differents tools and with different objectives in mind.
- Level of precision
- Existence of gaps of information due to the lack of relevant details in historical sources.
- Phases:



- » CONCEPTUALIZATION
- » DESIGN OF A DATA MODEL
- » IMPLEMENTATION



# **Catographical Corpus**

- Polytechnic university of Madrid:
- Miguel Ángel Bernabé Poveda
- Adolfo Urrutia
- Alberto Fernández
- Daniel Orellana
- Marta Guerrero
- Teresa Iturrioz
- Willington Siabato
- Monica Wachowicz







# What type of historical database is needed for making a GIS that is spatiotemporal and dynamic?

Localization, geometry, high-level concepts



activities: actions taken by agents

•Events: with a summary of historical events

Processes: geospatial process

"Dynamic is a common term used to characterize the work of forces that drice the behaviour of a system and the system's componentsIndividually and collectivelly"

May Yuan (Department of Geography, University of Oklahoma)



# Three stages:

- 1. Compilation of the Databases (data and type of information contained)
- 2. design and description of the Data model (oriented to agents and cooperation)
- 3. Final objective: sharing data and creation of a SDI (Spatial Data infraestructure) <a href="http://www.idee.es">http://www.idee.es</a>



# DATABASES oriented to Agents, Trade and Cooperation in maritimes routes: *Historical GIS DynCoopNet-CSIC*

Ana Crespo



Port Cities, Maritime Routes, Fleets and Galleons, Merchant Communities, Monopolistic Companies Antoni Picazo



Commercial Data, Manila Trade, Ports, Goods, Merchants' Correspondence, Conceptual Space vs. Real Space. David Alonso



Fiscality and Trade in Early Modern Spain, Roles of AGENTS.

**Atlantic System + Caribbean** 

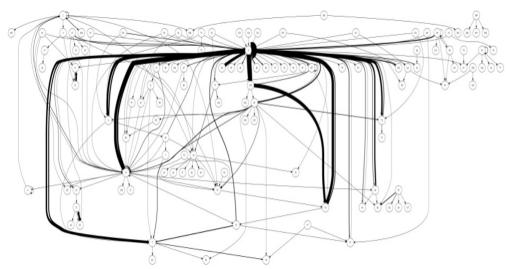
**Asian System** 

**Hispanic Monarchy Financial System** 





## CrespoDynCoopNetDATA **Collections**



Graph: representing maritimes connections Between ports and agents networks (used the DynCoopNet Data Provider Interfaz)

- DATA BASE: European Atlantic Trade, ca. 1650-1780.
- Connections between important commercial areas: **Systems**.
- Maritime routes (specific ships and fleets, agents involved, types of negotiations and cooperation)





# CrespoDynCoopNetDATA **Collections**

- Information about merchants networks, trading activities and cooperation between agents and merchant communities.
- DIGITAL **REPOSITORY CSIC:**
- http://digital.csic.es/

#### **GIS Laboratory CSIC, Madrid, Spain**



Crespo's team: Juan Manuel Sánchez-Crespo, Roberto Maestre, Esther Pérez Asensio



#### **Antoni Picazo Muntaner**

# Data bases: Phillipine trade relations with Indian and Pacific Oceans

- Visibles and Invisibles Networks:
  - data showed a high degree of fraud.
  - configuration of invisible networks
  - extreme virulence of the clash between "invisible network" Hispanic to control illegal trade in Acapulco
- Cartograhpy/Ports



PicazoDynCoopNet DATA SETS



# David Alonso García Alonso DynCoopNet DATA SETS



Financial System of the Hispanic Monarchy

Interconnected networks of merchants And financiers

XVI century Castille

AGENTS: Emphasis on their family relationships, institutional context, subsystems



## DATA MODEL

Objective: INTEGRATES
 all data, is scalable and with great
 potential; is capable of answering
 any questions and reaching
 scientific objectives raised by
 the end user.

- Three basic questions:
- 1. socio-economic system
- 2. Merchant networks
- 3. Trade circles

- Physical model: two blocks of historical information:
  - Life-cycle of ships involved in commercial operations
    - Cooperation relationships established by AGENTS in specific geographical spaces and times
- Conceptual design: emphasizes relation between information blocks



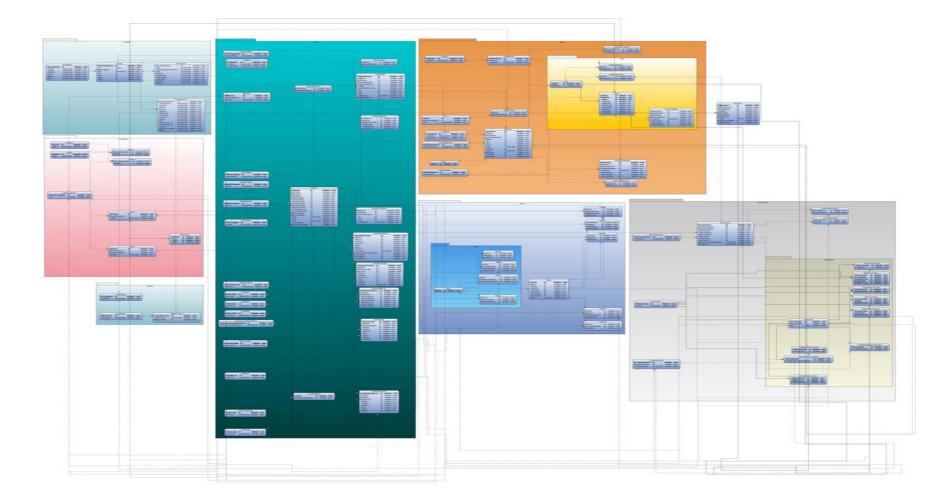
EUROPEAN

CIENCE COUNDATION





### Conceptual Data of GIS DynCoopNet in **UML** notation



UROPEAN

**TOUNDATION** 

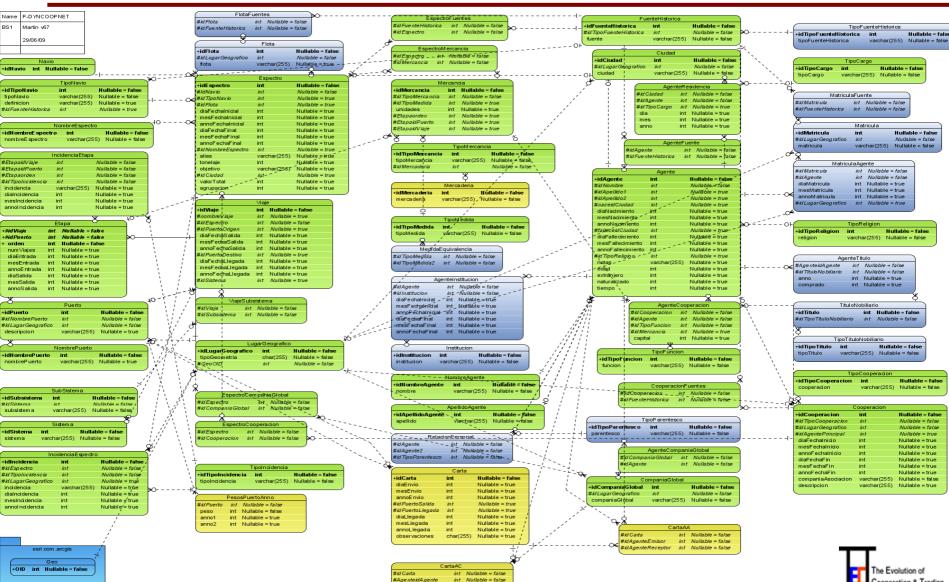








#### 4. GIS Data Model



#id Compania Global int Nullable = false

int Nullable = true

## The Evolution of

**TOUNDATION** 

#### 4. Data Model. Sea Routes and Ships

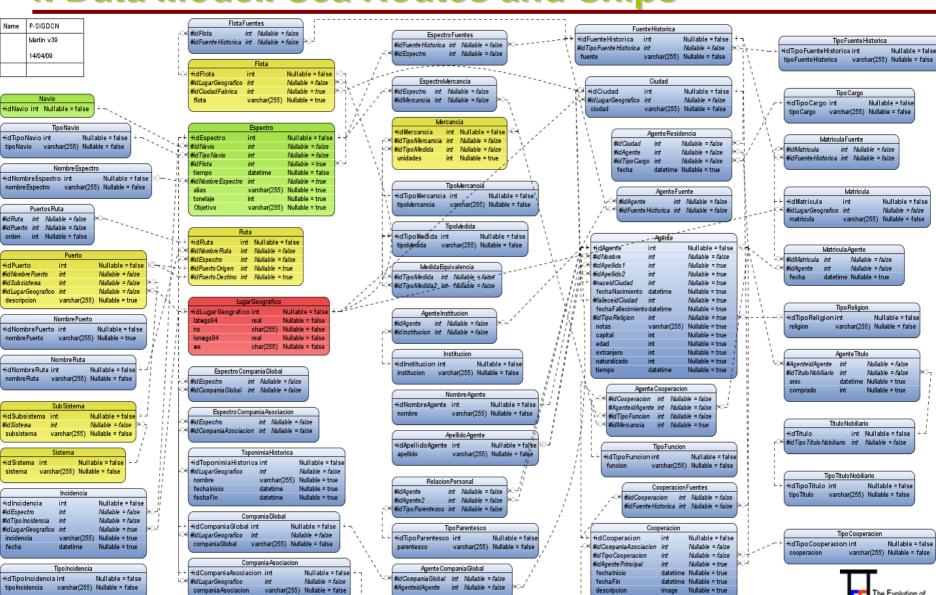
CONSEJO SUPERIOR DE INVESTIGACIONES

CIENTÍFICAS

MINISTERIO

DE CIENCIA

E INNOVACIÓN



POUNDATION

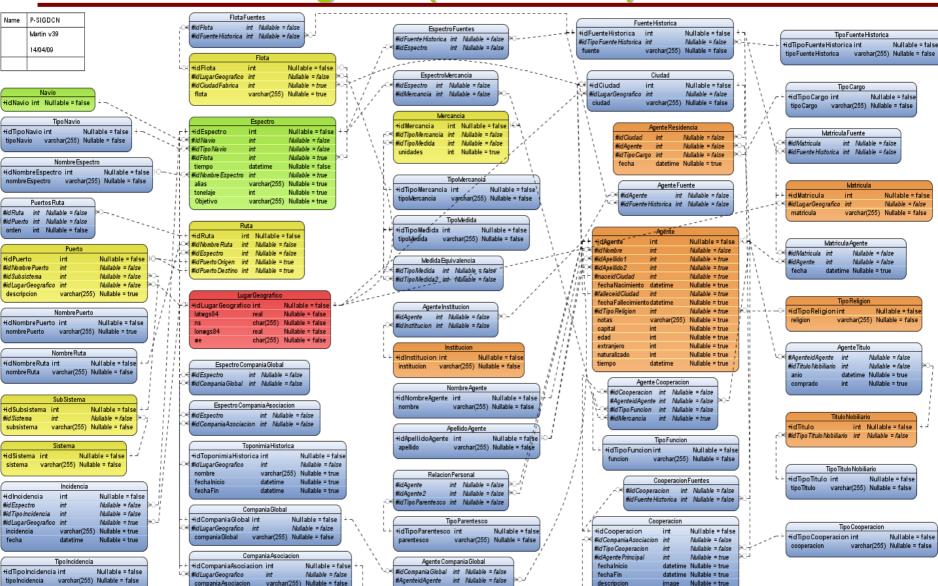
# CONSEJO SUPERIOR DE INVESTIGACIONES CIENTÍFICAS CIENTÍFICAS

MINISTERIO

DE CIENCIA

E INNOVACIÓN

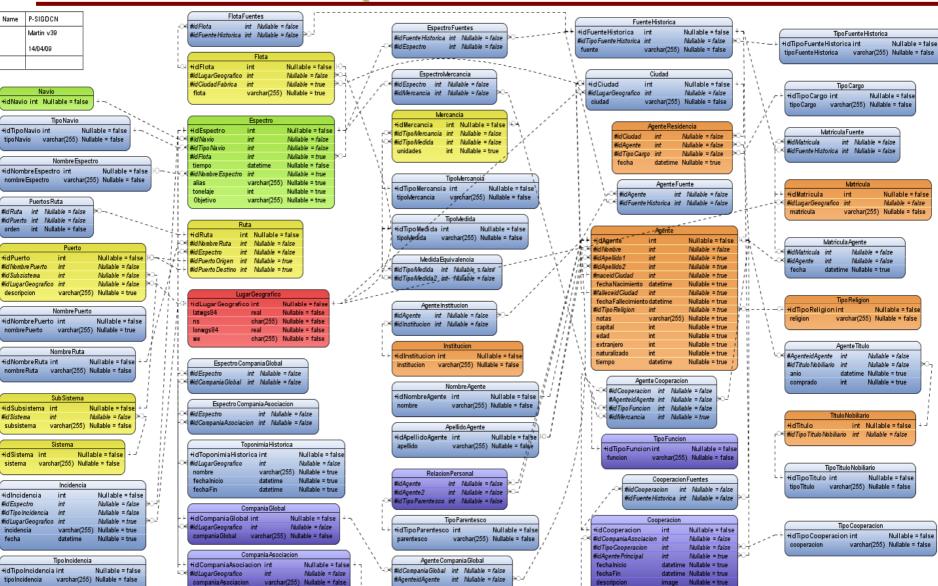
#### 5. Data Model. Agents (merchants)







#### 5. Data Model. Cooperation

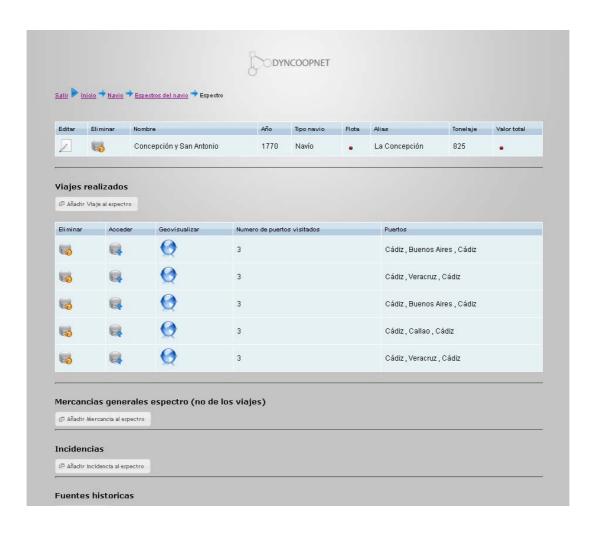






#### DynCoopNet Data provider

#### https://161.111.47.117/dyncoopnet3/ticket.jsp



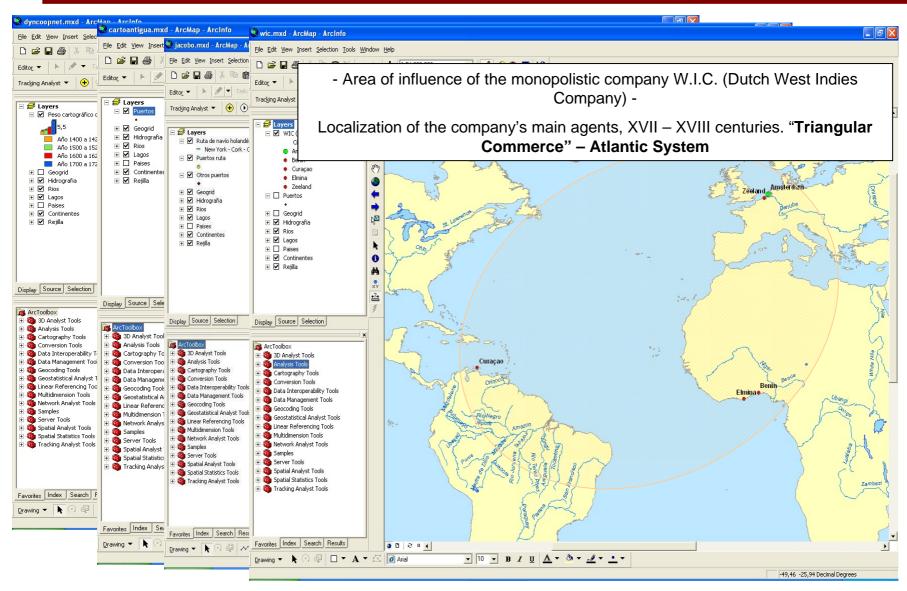
EUROPEAN

DCIENCE





#### 4. Geovisualization and analysis with GIS

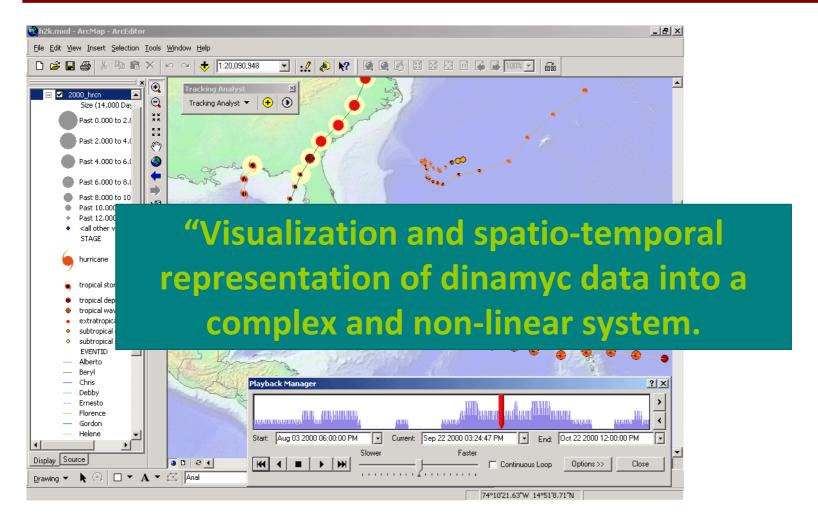


EUROPEAN





#### 6. Spatio-temporal geovisualization







# http:digital.csic.es/ Instituto de Historia



CONSEJO SUPERIOR DE INVESTIGACIONES CIENTÍFICAS Secretaría General Adjunta de Informática

> Centro de Ciencias **Humanas** y Sociales





