



The Institute for Environment and Sustainability

Prof. Dr. Leen Hordijk

Director





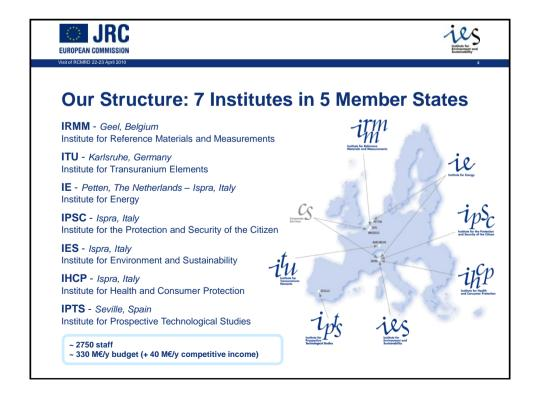
IES Mission Statement

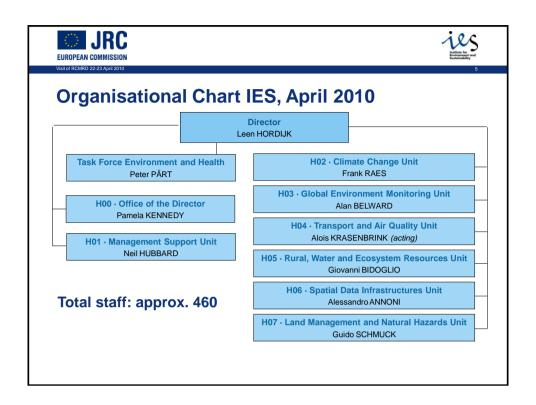
The mission of the Institute for Environment and Sustainability is to provide scientifictechnical support to the European Union's Policies for the protection and sustainable development of the European and global environment.




Customers: EC, EEA, EP, Member States, Global Organisations






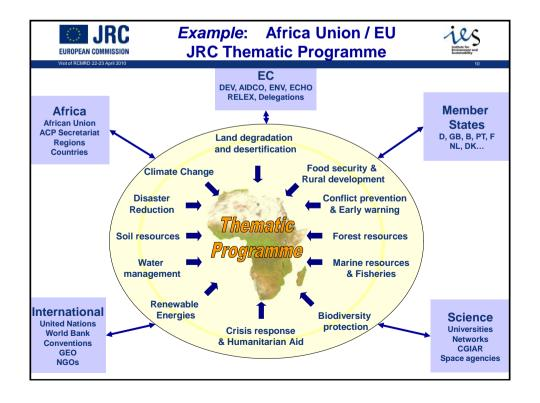














IES Networking



· National Institutes

PEER Group (ALTERRA, CEH, CEMAGREF, NERI, SYKE, UFZ, JRC-IES), European Soil Bureau Network, Air Quality Reference Laboratories

European Institutions

EEA, ESA, ECMWF

African Institutions

AUC, Regional Economical Centres (REC), RCMRD, ...

· Global Organisations

FAO, WHO, WMO, GEO / GEOSS, UNEP, UNFCCC, UNCCD, UN CBD, IIASA



Technical Infrastructures for Environmental Research





- Vehicle Emission Laboratories (VELA 1-7)
- European Reference Laboratory for Air Pollution (ERLAP)
- High Performance Analytical Laboratories, incl. 3 Mobile Labs
- EMEP/GAW Super Site (Climate Monitoring) at the JRC Ispra
- Greenhouse Gas Flux Measurement Towers
 San Rossore and Parco del Ticino
- Marine measurement stations in the Adriatic and Baltic Sea





Where next?



Director's presentation to all staff – 18th December 2009

- THE main Ispra site Investment:
 - 200 staff, 6 main labs, meeting rooms, storage, server room, will host Units H00, H01, H02, H05 and part of H04
 - IES retains 26a, 23/24, 44: (hence, reduced from 14 to 5 buildings!)
 - Designed to high Environmental standards

• Status:

- Approval given by budget committee of Council, awaiting approval of budget committee of Parliament (26 Jan 2010 meeting)
- The building contract (for 2 buildings, IES and IHCP) is ready to sign
- The site services contract ("customer's friend") is ready to sign







Key Information Systems and Databases

- Technical Secretariat of INSPIRE / European Geoportal
- Water Information System for Europe (WISE)
- European Forest Fire Information System (EFFIS)
- European Flood Alert System (EFAS)
- WMO World Data Centre for Aerosols
- Radioactivity Environmental Monitoring Database (REM)
- · European and Africa and Northern Circumpolar Soil Database
- Global Land Cover 2000 Database
- Assessing protected areas in Africa Tool (APAAT)
- EU Water Initiative Communication and Information System (EUWI-CIS) & AquaKnow project
- · Database on burnt areas in Africa





Broad Customer Base

- DG Environment & DG Climate Action
- DG Agriculture and Rural Development
- DG MOVE
- DG External Relations,
 DG Development, DG EuropeAid
- DG Regional Policy
- DG Eurostat
- DG Research
- · DG Enterprise and Industry
- DG Health and Consumer Protection
- European Environment Agency
- African Organisations (AUC, RCMRD, RECs, etc.)
- UN Organisations (UNEP, WMO, FAO etc.)



